

Uist Unearthed – developing digital heritage tourism

Dr Emily Gal and Dr Rebecca Rennell UHI North, West and Hebrides | UHI Archaeology Institute

Outer Hebrides Tourism Community Conference

Wednesday 1st November 2023





COMHAIRLE NAN EILEAN SIAR



Uist Unearthed – developing digital heritage tourism

- Challenges, opportunities and audiences
- Uist unearthed how does it work?
- Feedback and project impact
- Next steps



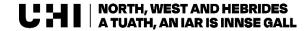
Challenges and opportunities

U HI NORTH, WEST AND HEBRIDES A TUATH, AN IAR IS INNSE GALL

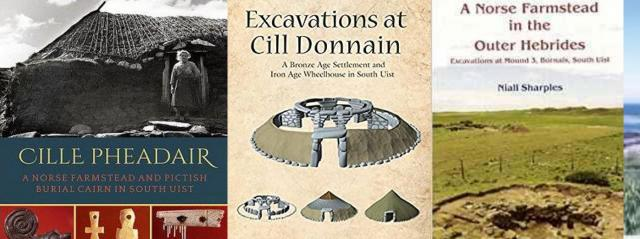


Opportunity – internationally significant archaeology





Opportunity - amazing research resources



Mike Parker Pearson and Marek Zvelebil and the

FROM MACHAIR O MOUNTAINS in terminant in the out has not in the linest (1).

HIRT PARKIN PLICS."6

OUTER HEBRIDES The Last 14,000 Years

The

A

Roundhouses and the dead in the Hebridean Bronze Age and Iron Age

on Iscani Mulville, Helen Smith

Martin Kent



Hebridean Norsemen

BETWEEN

LAND AND SEA

Exploring the Norse Period with archaeological artefacts from across the Outer Hebrides

9 June - 2 September 2017 Closed Sunday & Monday- late opening till 7pm on Friday

Museum nan Eilean Sgoil Lionacleit Benbecula

museumU&B@cne-siar.gov.uk 01870 603692



NORTH, WEST AND HEBRIDES A TUATH, AN IAR IS INNSE GALL

Challenges – Heritage interpretation & maintenance





Challenges - Fragile landscapes



Challenges - invisible heritage



Challenges > Opportunities

- Rich archaeological landscapes
- Incredible preservation
- Buried remains
- Sense of discovery



Orkney World Heritage sites © Richard Welsby. Licensor www.scran.ac.uk



Mobile app: Uist Unearthed. AR reconstructions of five key archaeological sites along the Hebridean Way in Uist and Benbecula

Multi-media exhibition:

Interactive screens, printed 3D objects, VR headsets, interactive games.

UHI NORTH, WEST AND HEBRIDES A TUATH, AN IAR IS INNSE GALL





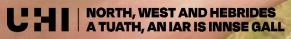






Cladh Hallan, South Uist





0

an in the way to take the

The and it is a m

ANC.

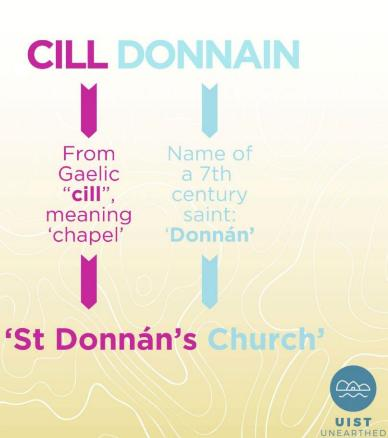


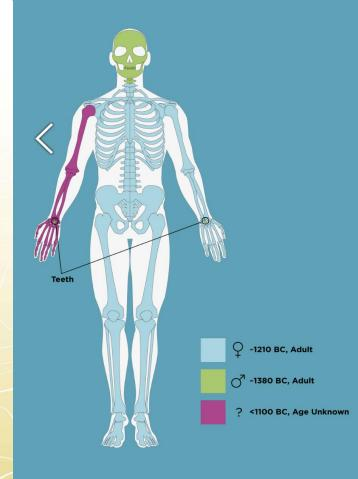


Multimedia app content

COMPOSITE MUMMIES

How many people's remains formed the mummies that were discovered here, and who might they have been?







BÒRNAIS

Fàilte gu Bòrnais. 'S e Bòrnais a bh' air aon de na bailtean Lochlannach a bu mhotha ann an Alba. Faodaidh tu an taigh-fada leòmach seo on 11mh linn a rannsachadh le bhith a' fosgladh a' mhic-shamhail Fìorachd Leasaichte gus barrachd ionnsachadh mun làrach agus na daoine a bha a' còmhnaidh ann.

CHI NORTH, WEST AND HEBRIDES A TUATH, AN IAR IS INNSE GALL

All app content bilingual Additional bespoke content

Gàidhlig





LORGAN

Chaidh Hàlann a rannsachadh le àrceòlaichean à Oilthigh Sheffield eadar 1989 agus 2003. Bha na làraichean roeachdraidheil slàn air an lorg ri linn 's gun robh daoine a' cladhach gainmheach air a' mhachaire.

Mar a chìthear san dealbh, chleachd na h-àrc-eòlaichean siostam griod airson











Feedback and project Impact



A TUATH, WEST AND HEBRIDES A TUATH, AN IAR IS INNSE GALL SCHOOL PUPILS ENGAGED DURING WORKSHOPS











000

UIST

*



'UIST UNEARTHED' APP DOWNLOADS







"works superbly, brings it to life, our 9 + 11 year-old children enjoyed it!



"The best bit was the **immersive** nature of the AR experience"

"it is fun and innovative and interesting and well put together....and **it leaves no trace**"







UHI NORTH, WEST AND HEBRIDES A TUATH, AN IAR IS INNSE GALL "after we finished the app, we played around the site pretending to be the inhabitants of the

roundhouses - it prompted imaginative play"



The girls decided this would have been their house because they could keep all their toys in the wee den at the front. #BronzeAgeBairns #UistUnearthered



NORTH, WEST AND HEBRIDES A TUATH, AN IAR IS INNSE GALL The **#UistUnearthed** project is amazing! A real treat to see Cladh Hallan brought back to life with augmented reality wizardry.

apps.apple.com/gb/app/uist-un...



Loved using the new Uist Unearthed app today with @eimhear_fitzy 😍 @ArchaeologyLcc @egalArch



or iPhone

Wider impacts for tourism



A TUATH, AN IAR IS INNSE GALL

81% said they'd visit another archaeological site

Users spending average 45 minutes on the app

>15k hits on local businesses via app

37% estimated that they had spent between £10-£50

Heritage and Betro > Heritage

THE SCOTSMAN

 \equiv

The seven archaeological wonders of Uist drawn back into ancient landscape

Uist is bidding for its share of Scotland's archaeological glory with a new project that visualises its most thrilling ancient sites back in the landscape once again.

By Alison Campsie Thursday, 22nd July 2021, 4:45 pm

List Unwahled spp

News you can trust since 1817

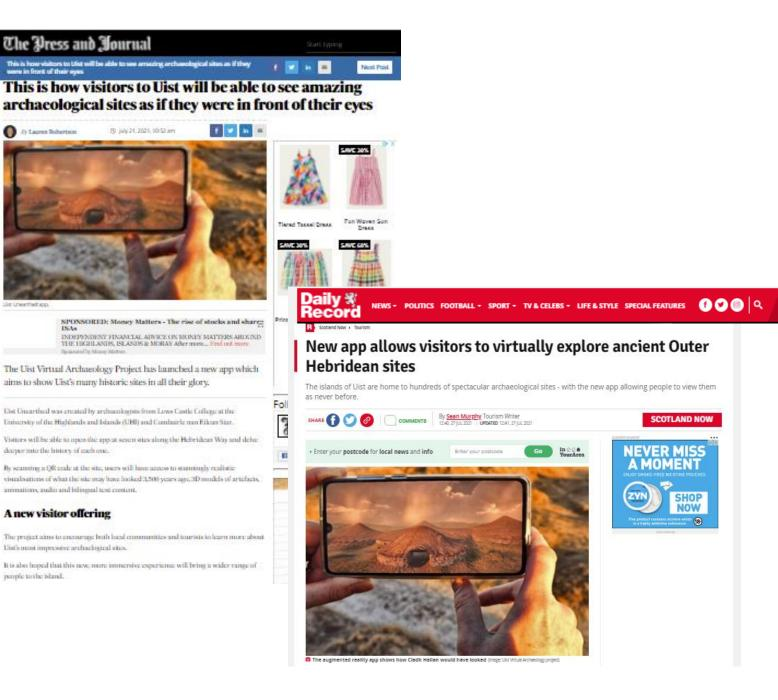


Cladh Hallan, a Bronze Age settlement in South Unit where t viscalised in the landscepe where it once stood. PR: UHL

Seven archaeological wonders of the islands will feature in a new app which allows the ancient landscape to emerge in front of the very eyes of visitors as they tread close to the sites.

The first is Cladh Hallan, a Bronze Age settlement in South Uist, which changed understanding of prehistoric life when two mummified bodies a male and a female - were found under one of the dwellings.

Press coverage



•







Uist Virtual Archaeology Project **Uist Virtual Archaeology Project** (UVAP) launched its new App 'Uist Unearthed' in July. Led by Lews Castle College UHI and Comhairle nan Eilean Siar the project encourages engagement with Uist's archaeology using **Innovative Augmented Reality**

(AR) technology.

For a small archipelago Uist boasts internationally significant archaeological sites, exceptional preservation of remains, and stunning archaeological landscapes. Nevertheless, there are few impressive upstanding remains. fewer still with any form of on-site interpretation and limited material in local museums. This is challenging for communities and visitors wishing o engage with its heritage. Uist has amazing archaeological stories to tell and information from decades of research.

The Uist Unearthed App sets out to tell these stories, as the first of its kind in Scotland - presenting location-based, GPS triggered, AR experiences of archaeological sites along the Hebridean Way. The first reconstructed site is Cladh Hallan - excavated by the University of Sheffield and known for the discovery of prehistoric mummified bodies.

The app contains stunningly detailed AR reconstructions of Bronze Age roundhouses alongside information from excavations, animations, and 3D artefact models. All content is bilingual, with Gaelic content reflecting on folklore and place-name studies. Over 2021/22, six further sites will be added to the app.

The app is free to download from iOS and Android stores now, and more information available on the project webpage. Emily Gal,

Uist Virtual Archaeology Project

A range of media are presented in the app, from life-size 3D models to animations, text, and audio itable for all and

Targeting heritage and archaeology interest groups

Promoting Uist's archaeology



UATH, AN IAR IS INNSE GALL

90% of users learnt something new about Uist's archaeology

40% said they'd learned something about Gaelic language and culture

88% recommended using the app or visiting the exhibtion to others

Wider recognition



Ùisdean Mac Ghilleasbaig Chlèirich Uist Unearthed & Sgoil Uibhist a Tuath



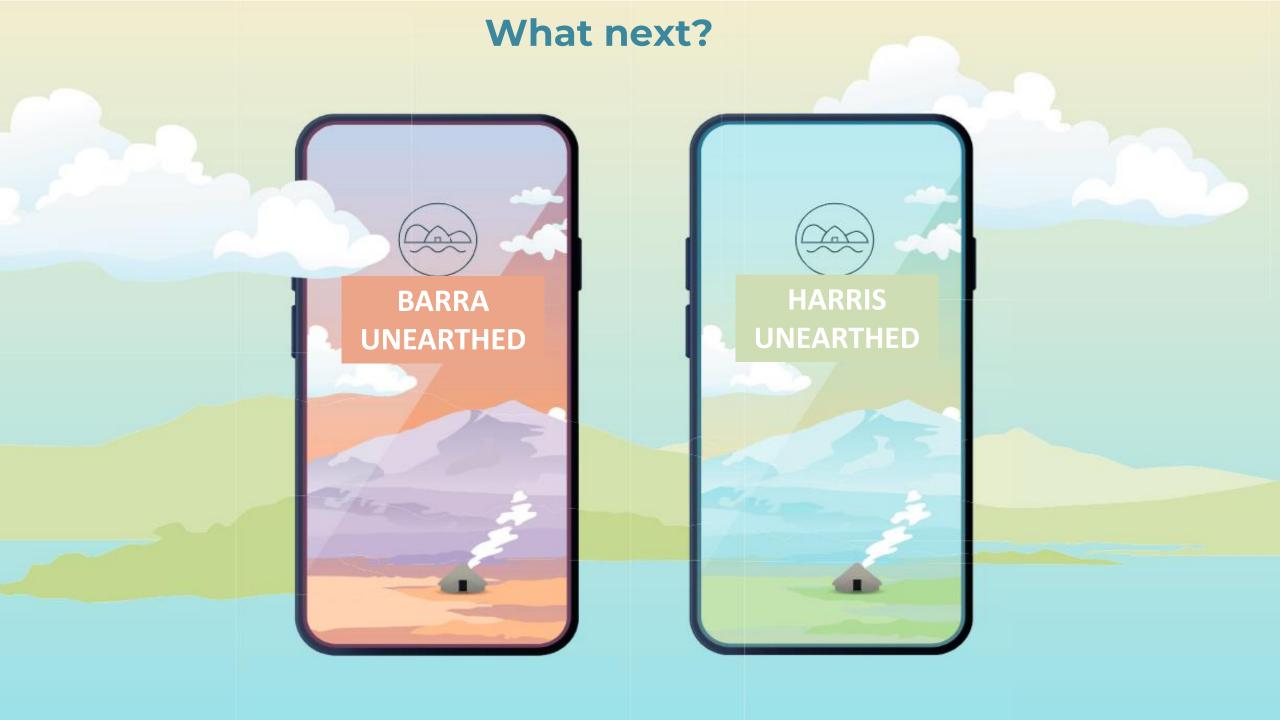
Bòrd na Gàidhlig le taic bho











U I I I NORTH, WEST AND HEBRIDES A TUATH, AN IAR IS INNSE GALL



COMHAIRLE NAN EILEAN SIAR







Eòrpa agus Alba Maoin Leasachaidh Roinnean na h-Eòrpa A' tasgadh ann an Àm ri teachd Gleusta, Seasmhach is In-ghabhail



P E E L (X)

ceòlas







 γ_{n}





emily.gal@uhi.ac.uk rebecca.rennell@uhi.ac.uk